Mediterranean Botany

ISSNe 2603-9109



https://dx.doi.org/10.5209/mbot.67589

Determination of sites of special importance for the conservation of threatened Orchid species in Colombia

Daniela Alba-Patiño¹, Fabián Martínez-Hernández¹ & Juan Francisco Mota Poveda¹

Received: 6 February 2020 / Accepted: 24 November 2020 / Published online: 14 May 2021

Abstract. Colombia is the country with the highest number of orchid species (4270), whose optimal habitat is cold and humid forests. However, the outlook for conservation is alarming, considering that deforestation is causing the loss of millions of hectares of forests. This situation has led to the existence of 206 endangered orchid species. Therefore, this research was conducted to determine Sites of Special Importance for the Conservation of Threatened Orchid Species in Colombia (SSICO), through an analysis of their spatial and altitudinal distribution using various databases, to make a selection of nature reserves on a municipality scale, using Marxan software, and employing relevant parameters (richness, rarity, and IUCN category).

Furthermore, the results were later compared with the Protected Areas System, determining their coverage to propose SSICOs. 674 records of the presence of threatened orchids in 277 municipalities were obtained. Urrao, Abrego, and Frontino were the areas with the greatest richness and rarity. Marxan selected 47 municipalities located mostly in the Andes region, and four SSICOs were prioritized, which are located in the Antioquia, Norte de Santander, Nariño and Putumayo provinces. These SSICOs, in addition to being points of great biodiversity, are areas with special socio-economic characteristics that influence the management of natural resources. These areas require timely attention, research, and intervention by environmental authorities because of their importance for conserving orchids and Andes Forests.

Keywords: Andes Forest; Biodiversity; Marxan; Orchidaceae; Protected areas.

How to cite: Alba-Patiño, D., Martínez-Hernández, F. & Mota Poveda, J.F. 2021. Determination of sites of special importance for the conservation of threatened Orchid species in Colombia. Mediterr. Bot. 42, e67589. https://dx.doi.org/10.5209/ mbot.67589

Introduction

Megadiverse countries are those that host the highest biodiversity index on Earth, measured by the total number of species in a country, the degree of endemism of those species, and their high taxonomic levels (Mittermeier et al., 1999). The Centre for Environmental Conservation Monitoring, an agency in the United Nations Environment Programme, has identified 18 megadiverse countries located mainly in Southeast Asia and the Americas, characterized by having more than 70% of the planet biodiversity on 10% of its surface. Within these countries, Colombia contains the largest number of species per unit area on the planet, making it the second most megadiverse country after Brazil (LMMC, 2019). In its territory, there are regions such as the Andes Mountain Range and the Biographical Chocó, considered as Hot Spots. These are conservation priority zones due to their high species richness, in terms of levels of endemism, the number of rare, threatened species, in relatively small areas that face important threats of habitat loss (Reid, 1998).

These characteristics of great biodiversity result from the privileged geographic location of the country and its enormous environmental heterogeneity. Currently, Colombia is estimated to be the country with the highest number of orchid species globally, with 4270 species grouped into 274 genera, of which 71% contain fewer than ten species, half of the Colombian orchid species being grouped into only nine genera. *Epidendrum* is the richest genus (527 species), followed by *Lepanthes* (361 spp.) and *Stelis* (276 spp.) (Betancur *et al.*, 2015). Over the last few years, publications in which new species are described continue to appear (e.g., Szlachetko & Kolanowska, 2019, 10 species). Orchids are among the largest and most diverse families of angiosperms, characterized by being in almost all terrestrial ecosystems and being of great ecological, social, and economic importance, both locally and internationally.

As for the social component, since ancient times, orchids have been recognized by different cultures as plants with ornamental, medicinal, edible, aromatic, aphrodisiac, narcotic, and spiritual uses (Arditti, 1992). In Colombia, the indigenous communities assign them many of said uses, particularly the latter ones. Currently, they are mainly used for ornamental purposes, and the main crops are found in the departments of Antioquia, Boyacá, Caldas, Cauca, Cundinamarca, Quindío, Risaralda and Valle del Cauca (Betancur *et al.*, 2015). In economic terms, the export of orchids in 2010 represented a national income of about 120000 US (flowers are difficult to export due to the restrictions of

Department of Biology and Geology, CECOUAL, University of Almeria. CITE II-B, Ctra. Sacramento s/n, 04120-La Cañada, Almería, Spain. E-mail: fdaniela.albap@gmail.com

the Convention on International Trade in Endangered Species of Wild Fauna and Flora (CITES)) whose main destinations are Germany, Australia, Canada, United States, France, and Japan (Cárdenas & Rodríguez, 2011).

As far as important ecological characteristics are concerned, it is worth highlighting that orchids are plants with "stress tolerance" adaptation strategies, which live with some limiting environmental factor; for example, most epiphytes tolerate a degree of water scarcity could be detrimental to many other plants. Simultaneously, their habitats are often deficient in mineral nutrients (Arditti, 1992). Another outstanding attribute is their ability to develop symbiotic relationships with fungi and ants. Most orchids will not germinate without mycorrhizae and in adulthood, their relationship with ants allows them to be healthier plants and suffer less in periods of drought. The last ecological characteristic to add is that they are CAM (Crassulacean Acid Metabolism) type plants. These plants' stomas open at night, when the atmospheric humidity is much higher, and the carbon dioxide is fixed and stored as malic acid. During the day, carbon dioxide is released and used in photosynthesis, reducing water and respiratory carbon dioxide loss. In addition, epiphytes fix the carbon dioxide that the forest canopy produces and, when water is abundant, function as C3 plants (Dressler, 1982).

The optimal habitats for South American epiphytic orchids ids are the cold and humid cloud forests (Andes forests), as they show greater abundance and maximum diversity (Grentry & Dodson, 1987). Between 60% and 73% of orchids in Colombia grow in the Andes forests, representing only between 3 and 4% of the national territory (Betancur et al., 2015). However, the outlook for orchid conservation is alarming considering that millions of hectares of forests are being lost annually to deforestation, especially for establishing crops, livestock, timber extraction, urban development, mining, and oil exploration (Doumenge et al., 1995). This situation of habitat loss has led to the current existence of 206 species of threatened orchids in the country, registered in the Red Book of Colombian Plants (Calderón-Sáenz, 2006), in Administrative Ruling 1912 of the Ministry of Environment and Sustainable Development (2017) and protected by CITES.

In 2015, the Ministry of Environment and Sustainable Development and the National University of Colombia developed the Plan for the Study and Conservation of Orchids in Colombia. They analyzed the importance and current situation of this family of plants, making a general diagnosis of the more than 4000 species of orchids registered in the country, to develop an action plan for their conservation (Betancur *et al.*, 2015).

It is clear that orchids are key elements in the conservation of biodiversity; they are emblematic plants in the country and are being seriously threatened by human activity. Their conservation must combine habitat protection with greater insight into the species and their distribution, evaluate orchid flowers in different regions, develop databases, and generate distribution maps. There is also a need for involving users of local resources in said species and ecosystem conservation projects, dissemination activities, and the creation of information networks (Orejuela-Gartner, 2012). Their knowledge of local resources and ecosystem dynamics can complement that of scientists in conservation efforts. In addition, the involvement of these stakeholders can also improve incentives for the ecosystem (Schultz *et al.*, 2007).

For these reasons, it might be hypothesized that, since the Andes forest is the main habitat for the different orchid families in Colombia, improving the knowledge about the population distribution of threatened orchid species in the country and determining strategic areas for their conservation will contribute to the preservation of the Andes forests, the maintenance of natural flows, the interspecific relationships and the services provided by these ecosystems. This study's main objective is to determine the Sites of Special Importance for the Conservation of Threatened Orchid Species in Colombia (SSICO). To do this, the current geographic distribution of these species was determined firstly. Secondly, the municipalities of the greatest importance for their conservation were defined, and finally, an initial proposal for the SSICO was made.

Material and Methods

Study area

Colombia is located in the intertropical fringe of the world. Its territory has an extension of 1.141.748 continental km² and 988.000 maritime km²; it is framed within the 12°30'40" N (Punta Gallinas, Guajira) and 4°13'30" S (Amazon river) and between 66°50'54" W of the Greenwich meridian (Guainía province) and 79°01'23" W to the west of that meridian in Punta Manglares (Nariño province). The fundamental element that configures Colombia's biophysical system is the Andes mountain range, which reaches its highest degree of structural complexity. To the south of Colombia, the Andes are divided into three mountain ranges, generating a complex orographic system that conditions the biophysical characteristics of the territory. With elevations up to 4200 m, the Western mountain range is detached from the central mountain range in the southwest of the country; the Central mountain range is the highest elevation and expands southwards into the eastern mountain range of Ecuador; its northern end is the Serranía de San Lucas. In addition, the Eastern mountain range is the widest of the three and comparatively the lowest, having its north end in the Serranía del Perijá on the border with Venezuela (Rangel et al., 2011).

The orography and the location of the country determine the differences of the climate, producing five large geographic regions, which are characterized by their physiography, climate, vegetation, and soils. These are (Guhl, 2016):

 The Caribbean region is located in the north of the country. It is characterized by its plains and low mountains that do not exceed a mean altitude of 300 m, with climates from arid to semi-humid and a mean temperature between 27-20 °C. As it is the mouth of the main rivers in the country, most of its soils are of alluvial origin.

- 2. The Pacific region, with humid and super humid climates. Its rainfall reaches 10.000 mm per year. It is located to the west of the national territory, characterized by mighty rivers and low altitudes combined with small foothills such as the Serranía del Baudó. Its main ecosystem is the Tropical Rainforest.
- 3. The Andes region, on which the three mountain ranges of the Andes and the main rivers of the country (Magdalena river and Cauca river) extend, generates a high variety of climates that goes from the low and warm zones up to the high summits. 70% of the population inhabits this region, including most economic activities.
- 4. The Orinoco region, characterized by extreme events of drought and humidity throughout the year, is located to the east of the country. Their

most characteristic ecosystems are the South American savannahs and the foothills.

5. The Amazon region, with a humid climate characteristic of the Amazon rainforest, is located in the south of Colombia. Its main rivers, Caquetá and Putumayo, flow into the Amazon, generating floodable areas at certain times of the year. It is the region of the country with the smallest population and mostly belonging to indigenous communities. In order to preserve the strategic country ecosystems, the Protected Areas National System was created, which includes all protected areas of public, private or community governance, and national, regional, or local management, which total 309236.68 km² representing 14.52% of the national territory (maritime and terrestrial) (Parques Nacionales Naturales, 2010). Figure 1 shows the country's geographical regions, along with the distribution of the Protected Areas National System.

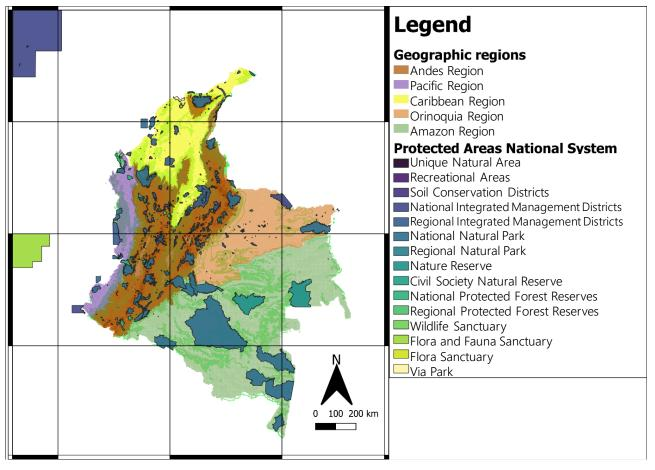


Figure 1. Map of the geographical regions of Colombia and the Protected Areas National System.

Geographical distribution of endangered orchid species determination

Data collection

Following the information provided by Volume 6 in the Red Book of Colombian Plants - Orchids, the technical categorization sheets (according to IUCN) for the 207 threatened orchid species in the country were obtained. Six orchids are Critically Endangered, 64 Endangered, and 137 are Vulnerable (Calderón-Sáenz, 2006). It was first necessary to update the nomenclature of the orchids since 33 species currently have a different name from the one recorded in the book. In addition, *Masdevallia expansa* is nowadays considered synonymous with *Masdevallia caudata*

Lindl. In the book, they are registered as two different species. For this reason, the number of threatened species was reduced to 206, according to the current nomenclature. The list of threatened orchid species with their present nomenclature, author, and IUCN category is shown in Appendix 1.

From this list and following the indications of Martínez-Hernández et al. (2011), a chorological database was compiled corresponding to the distribution of these species; these data were obtained from different sources of information. First of all, the records of identified species in three online databases, GBIF (GBIF.org, 2019), Epidendra (University of Costa Rica, 2012), and Tropics (Missouri Botanical Garden, 2019) were gathered. Afterwards, books at the provincial level (Castellanos-Castro & Torres-Morales, 2018) (Idárraga et al., 2011), peer-reviewed scientific papers (Viveros & Higgins, 2007; University of Costa Rica, 2012; Yepes-Rapelo et al., 2015; Martínez et al., 2016) and different volumes of the Orchidology Colombian Society Journal (Sánchez, 1993; Vélez De Vill, 2015; Villegas, 2015, 2016; Ordóñez-Blanco, 2017; Posada, 2018) were consulted, obtaining 674 records of presence (the presence matrix can be found in Appendix 2).

Due to the heterogeneity in the spatial scale of the records obtained (most of them did not have coordinates), it was necessary to determine a geographical reference unit that would maintain the same spatial scale in all the records and facilitate subsequent mapping. This unit was the figure of the municipality since these have an established delimitation and allow for the incorporation of records without specific coordinates.

Richness, rarity, and altitudinal distribution

The information in the database was organized into a matrix with columns for plant taxa and rows for the 277 municipalities, where the value of (1) would indicate the presence of the species and (0) their absence. Then, species richness was calculated as the sum of species present in each municipality. And finally, continuous rarity was calculated. This parameter tried to measure the proportion of rare species (species with limited biogeographic distribution) present in a municipality and was obtained by adding the inverse of the number of records by localities where each species was found (Martínez-Hernández et al., 2009). These results were expressed in a geographic information system (QGIS Development Team, 2019), based on the shapefile of the Colombian municipalities obtained from the SIAC Geo service portal (2019). It is necessary to highlight that due to the lack of information about the chorological data of the species analyzed, there may be an underestimation of the presences and absences considered.

Additionally, altitudinal distribution analysis of the orchids studied was conducted, by using the mean altitude value over which each of these species occurs, to determine their altitudinal distribution by genus through a box plot, using Microsoft Excel. Finally, to determine whether there was a correlation between the municipalities' altitude and richness and rarity, an elevation profile was carried out in the municipalities with threatened orchids (277), using QGIS, to establish an approximation of their maximum and minimum altitude. With the values obtained, the mean altitude and the altitudinal variation (subtraction between the maximum and minimum altitude) were ascertained. These four altitude variables were used as independent variables, while richness and rarity were assumed as dependent variables. To know the distribution type (normal or non-normal), a normality test was applied (Kolmogorov-Smirnov Test; P > 0.05)) (Rahbek, 1997).

As these variables presented a non-normal distribution, Spearman's Rho correlation coefficient (p<0.05) was implemented to co-relate the four altitude variables with the municipalities' richness and rarity (Stevens, 1992). The statistical analyses were performed with the aid of IBM SPSS software.

The most important municipalities for the conservation of endangered orchid species

Marxan: Reserves selection

Marxan was used for reserve selection. This software was specifically designed to determine areas that should be preserved according to biodiversity records. Marxan assists in designing nature reserves systems that encompass several management units addressing specific conservation problems using a set of ecological, social, and economic criteria (Mendoza-Fernández et al., 2010). It selects planning units according to targets, goals, and software settings. Targets could be any type of spatial information, including ecological systems or species occurrences (Loos, 2011). Goals represent the amount of each target that is required in the solution. Marxan uses a heuristic algorithm called "simulated annealing" that achieves near-optimal results in less time than would be required by optimization algorithms (Angelis & Stamatellos, 2004).

Before executing the software, a species-specific value (the species penalty factor) must first be entered. For this reason, and to compare different Marxan results, in the first analysis, all species were assigned the same value (1). Then, the process was repeated assigning a penalty factor directly proportional to the degree of the threat specified in Volume 6 of the Red Book of Colombian Plants - Orchids. Following Mendoza-Fernández et al. (2010), a scale was established based on the criterion of "Extent of occurrence" used by the IUCN (2001), where a value of 100 was assigned to species cataloged as "Vulnerable," 5000 to those "Endangered" and 20000 to taxa in the "Critical Endangered" category. For each run, an ideal number of iterations needed to be used, which depends largely on the number of planning units. 10000 iterations were implemented in the two runs, following Pérez-García et al. (2007).

Marxan offers two results for the two selections made: Best Solution and Summed Solution. The Best Solution includes only the planning units selected in the run that had the lowest overall objective function cost (Loos, 2011). The Summed Solution is a count of the number of times planning units are included in the solutions that result from each iteration of the software (Ball *et al.*, 2009). This result provides an index of each site's irreplaceability, which is defined as a frequency of site selection in the overall number of Marxan iterations (Pressey & Taffs, 2001).

The results were represented in the geographic information system used previously. Finally, the geographic units were selected that would have obtained 10000 iterations in the Summed Solutions and that would have been /chosen by the Best Solution, with and without a penalty factor. These final geographic units (municipalities prioritized) were represented in the Great Biomes of Colombia shapefile, to compare their distribution.

Priority sites for orchid conservation identification

Distribution of the municipalities prioritized by Marxan in the current System of Protected Areas

Colombia's Protected Areas National System defined two categories for classification. The first one consists of the Public Protected Areas (National Parks System, Protected Forest Reserves, Regional Natural Parks, Integrated Management Districts, Soil Conservation Districts and Recreation Areas) which are characterised by being administered by different state institutions and by the level of restrictions on economic activities. The second category corresponds to Private Protected Areas, composed of Civil Society Natural Reserves, private property that is voluntarily ceded by their owners to transform them into natural reserves (Anon., 2010). This system has geographic information available to the public, and from there, the shapefile of Single Registry of Protected Areas (RUNAP) used in this section was obtained.

The layer of protected areas was superimposed on the layer of municipalities prioritised by the reserve selection (Marxan) to determine the percentage of the area of the municipalities covered by any protection figure.

Selection of priority sites for orchid conservation

Adapting the methodology used by Forero-Medina & Joppa (2010), the protection criteria, degree of transformation of the land cover, and the number of threatened species were used to determine the biomes of national priority for conservation in Colombia. Two of these criteria (level of protection and number of

threatened species) were used to select specific areas over which, this study considers, it is necessary to create conservation plans and/or figures to achieve the maintenance and protection of the threatened orchid species in the country and its ecosystems. From the municipalities prioritized in the reserves selection, groups of municipalities were chosen whose percentage of coverage by protected areas was less than 17%, which could be grouped by proximity and that together, each group added a richness equal to or greater than ten and a minimum rarity of 6.9. These values correspond to the lower limits of the second category of these variables' classification (Figures 3 and 4). These areas are called Sites of Special Importance for the Conservation of Threatened Orchids in Colombia (SSICO).

Results and Discussion

Distribution and biodiversity parameters

Distribution

The 206 threatened orchid species were distributed throughout 277 municipalities that were part of 21 country provinces, including the capital city. The majority of municipalities with threatened orchid species were located in the Andes region (83.1%), followed by the Pacific region (8.7%). The Caribbean, Orinoco, and Amazon regions were poorly represented (8.2%). Figure 2 shows the municipalities with the presence and absence of the species analyzed.

Diversity parameters (richness, continuous rarity, altitudinal range)

The average number of threatened orchids per municipality was 2.43, while the highest record was 26 in the municipality of Urrao, Antioquia province. Of the 277 municipalities, only Urrao, Abrego and Ocaña had values between 16 and 26, which was the richest range, while 163 municipalities only had one species. The spatial representation of this result is shown in Figure 3.

Concerning continuous rarity, the average value per municipality was 0.75. The municipality with the highest value was again Urrao with 11.54, followed by Toledo (7.71) and Abrego (7.30), while 16 other municipalities had the lowest value of rarity (0.045). The municipalities with the highest richness and rarity values are located in the Andes region with mean altitudes ranging from 1350 to 2050 m asl. Figure 4 shows the map of rarity for threatened orchid species in Colombia. The richness and rarity values for each municipality analyzed (277) is shown in Appendix 2.

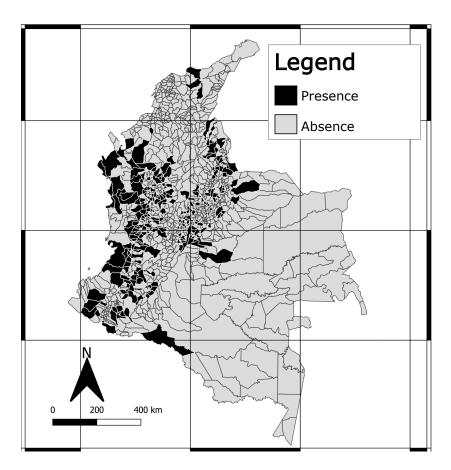


Figure 2. Distribution of threatened orchids in Colombia at the municipal level. The municipalities in black indicate the presence of the orchid species analyzed. The municipalities in grey indicate the absence of these species.

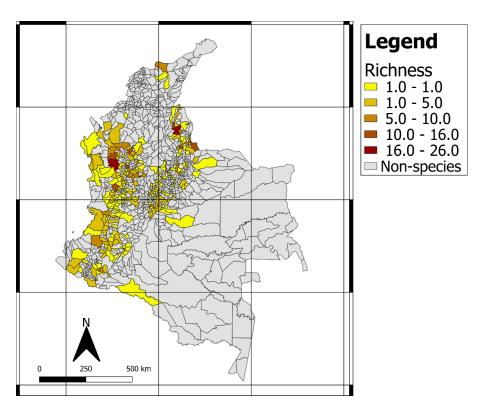


Figure 3. Map with richness ranges for threatened orchid species in Colombia at the municipal level.

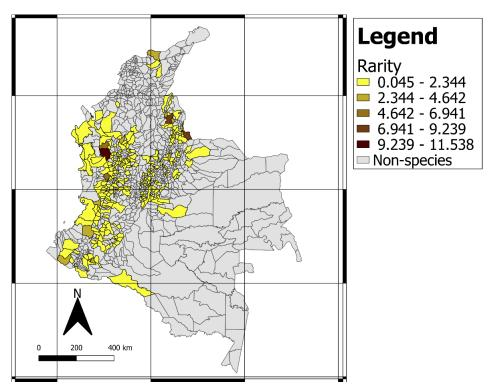


Figure 4. Map with rarity ranges for threatened orchid species in Colombia at the municipal level.

For discussion purposes, it is necessary to emphasize that species such as Masdevallia caudata Lindl, Cattleya quadricolor Lindl. ex Bateman, Cattleva trianae Linden & Rchb. f. and Oncidium alexandrae (Bateman) M.W. Chase & N.H. Williams, all categorized as "Endangered", currently have a wider geographical distribution, compared to what is recorded in the Red Book of plants of Colombia (Calderón-Sáenz, 2006). It is possibly due to two reasons. The first is the increase in research related to orchid inventories at a provincial level, as is the case in the Santander province where a List of Flora Orchidaceae was made (Martínez et al., 2016) with emphasis on its endemic species. Likewise, in the Cundinamarca province, public institutions (Humboldt Institute José Celestino Mutis Botanical Garden, Corpoica) and private entities (Pontifical Javeriana University) developed research where the richness and diversity of orchids in this province were determined (Castellanos-Castro & Torres-Morales, 2018). Another example is the study carried out in the province of Valle del Cauca in which the current and potential distribution map of Cattleya quadricolor Lindl. ex Bateman was generated. The ecological and demographic conditions in its habitat were also evaluated; threats, and drivers of change were identified and a management plan was generated (Reina-Rodríguez & Ospina-Calderón, 2013) as well.

The second reason is the increase in research on exsitu conservation measures, whose main objective is to propagate the seeds and raise the plants in nurseries to a stage where they can be reintroduced into wildlife areas within their original range. The first example of this is the study carried out by the José Celestino Mutis Botanical Garden and the National University of Colombia in which a non-symbiotic propagation of *Masdevallia caudata* Lindl obtained by different methods of natural or artificial pollination was carried out (Ordoñez-Blanco, 2013); another example of exsitu research is the non-symbiotic germination of seeds and in vitro propagation of *Cattleya trianae* Linden & Rchb. f., developed by researchers from the Francisco de Paula Santander University (Salazar Mercado & Vega-Contreras, 2017); and the germination and in vitro development of *Cattleya mendelii* Dombrain and *Cattleya quadricolor* Lindl. ex Bateman where an in vitro culture protocol was established for both species (Díaz-Álvarez *et al.*, 2015).

Another way of analyzing the distribution of threatened orchid species is according to their altitude. Grouping all the species in their corresponding genera (Figure 5), a high variability can be observed in some of them, as is the case of *Masdevallia* that has species living from 600 to 3600 meters above sea level. On the other hand, four genera are represented by only one species (*Comparettia, Diodonopsis, Embreea*, and *Guarianthe*).

The distribution quartiles of 11 out of the 16 genera are found between 800 and 2800 meters above sea level, bringing together 92.2% of the total species analyzed. The low and medium orobiomes of the Andes (Andes forest) are to be found within these altitudes, which are ecosystems defined by the presence of mountains conditioning the water regime and vegetation. Their average temperatures vary between 12 and 20°C (Fonseca & Torres, 2007).

As for rarity, there was a low, positive, and significant correlation with maximum altitude (p<0.05) and a better correlation with altitudinal variation (p<0.001). No correlation was found among the minimum altitude of municipalities and richness and rarity variables (Table 1).

Table 1. Correlation coefficients (Spearman-Rho) of the altitude variables (maximum, minimum, m	nean, and variation
altitude) with the richness and rarity at the municipal scale. Significant values in bold; **, sign	nificant correlation
at 0.01 level (bilateral); *, significant correlation at 0.05 level (bilateral).	

		Independent variable			
Ι	Dependent variable	Max Altitude	Min Altitude	Mean Altitude	Altitudinal variation
	Correlation coefficient	0.225**	-0.069	0.119*	0.292**
Richness	Sig. (bilateral)	0.000	0.253	0.047	0.000
	Ν	277	277	277	277
	Correlation coefficient	0.170**	-0.115	0.076	0.225**
Rarity	Sig. (bilateral)	0.004	0.055	0.208	0.000
	Ν	277	277	277	277

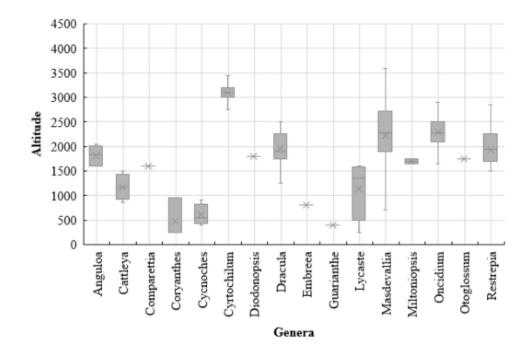


Figure 5. Box plot showing the average altitude distribution (y-axis) of the orchid genera analyzed (x-axis). Boxes comprise the two central quartiles, and whiskers indicate the 10th and 90th percentiles; correlations were also searched for between the altitudinal distribution of municipalities and richness and rarity variables. It was found that there was a low, positive, and significant correlation between richness and the municipalities' average altitude of (p<0.05). A moderate, positive, and significant correlation was between richness and the maximum altitude (p<0.001); and between this same variable and altitudinal variation (p<0.001) (Table 1).

Reserve selection at the municipal level

With the two selections made by Marxan (Figure 6), the first without and the second with a penalty value, the municipalities of the greatest importance for the protection of orchid species were obtained. The second selection of reserves, which weighed species according to their degree of threat, selected 11 different municipalities in its Best Solution compared to the first, and the Summed Solution assigned its maximum value to fewer municipalities (47 vs 49). Marxan results for the 277 municipalities with records can be found in Appendix 2.

Those municipalities were selected that would have been listed by Marxan in the two Best Solutions and that would have obtained the highest value of iterations (10000 iterations) in the two Summed Solutions, as priority municipalities. A total of 47 municipalities that met the above mentioned criteria at the same time presented the highest values of wealth and rarity. Each selected municipality was associated with the Colombian biome to which it belongs (Table 2).

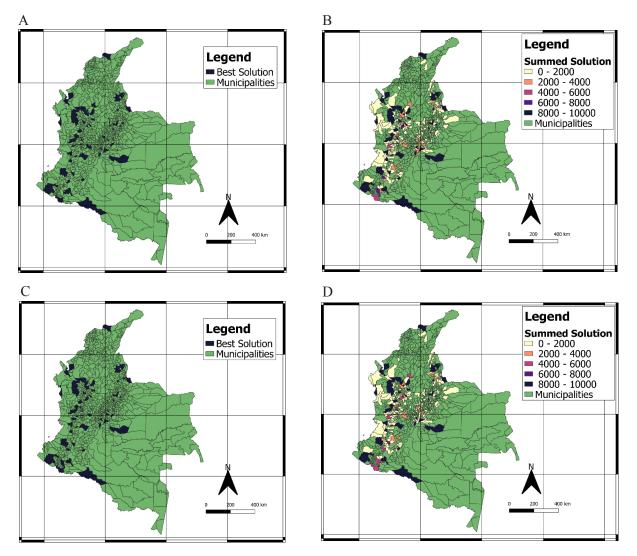


Figure 6. Marxan solutions are represented as follows: A, Best Solution without penalty factor at municipality level; B, Summed Solution without penalty factor; C, Best Solution with penalty factor; D, Summed Solution with penalty factor.

As can be seen, the first ten municipalities selected, which correspond to the highest values of wealth and rarity, are distributed in six departments: Antioquia (Urrao, Frontino, and Yarumal), Norte de Santander (Abrego and Toledo), Risaralda (Pueblo Rico), Putumayo (Sibundoy and San Francisco), Valle del Cauca (Darién) and Cauca (El Tambo), all of them are located in the Tropical Humid Zonobiome Orobiome. The 47 selected municipalities only represented 16.9% of the total number of municipalities with records (277) and were home to 81.1% of the threatened orchids. Figure 7 shows the spatial distribution of the 47 municipalities selected as priorities with their respective numeration according to their priority (numeration assigned in Table 2).

To approximate the biomes cited in Table 2, it is necessary to state that the tropical humid zonobiome, also called Tropical Humid Forest, is one of the nine zonal biomes defined by Walter (1977). It is characterised by greater rainfall than 2000 mm/year, a high percentage of humidity, a predominance of oxisol soils, and by being found only in latitudes between 10°N and 10°S. In Colombia, this biome has subdivisions determined by precipitation and altitude. The Tropical Humid Zonobiome Orobiome, also called the Andes Forest, where 33 of the 47 selected municipalities were located (70.21%) lies within these divisions. This biome can be classified into three main zones according to altitude: low mountain zone (500-1800 m asl), medium mountain zone (1800-2800 m asl), and high mountain zone (2800-4500 m asl). There are also other classifications of orobiomes that are not directly related to elevation above sea level but which are determined by factors such as soil nutrient deficiency, salinity, and flooding, as is the case with the Azonal Orobiome of the Tropical Humid Zonobiome and the Pedobiome of the Tropical Humid Zonobioma defined by a characteristic soil type within azonal vegetation (Fonseca & Torres, 2007). Figure 8 shows the spatial distribution of the 47 municipalities selected as priorities in the different Colombian biomes.

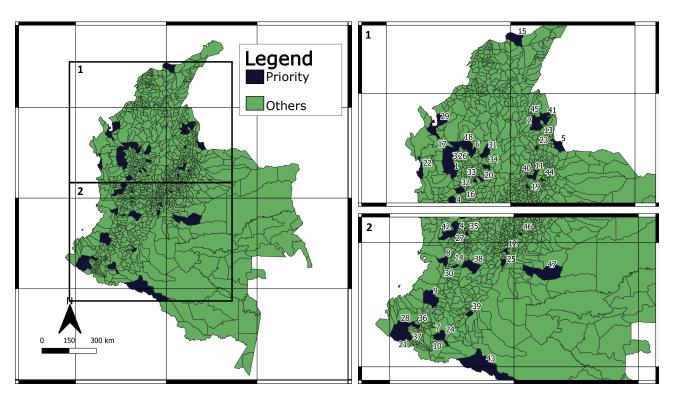


Figure 7. Distribution map of the municipalities selected as priorities.

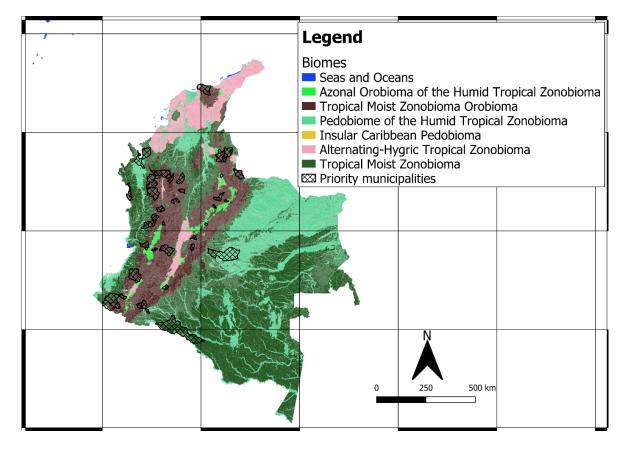


Figure 8. Distribution map of the municipalities selected as priorities in Colombian biomes.

Table 2. Values (and priority) of richness (R.), rarity, first reserve selection BSolution1 (Best Solution) and SSLON1 (Summed
Solution) and second reserve selection BSolution2 (Best Solution) and SSLON2 (Summed Solution) for the 47
municipalities with the highest level of endangerment (N°) in Colombia. Bsolution1 and Bsolution 2 have a value of 1 for all
cases; SSLON1 and SSLON2 have a value of 10000 in all cases.

°N	Code	SSLON1 and SSLON2 ha	Province	R.	Rarity	Biome
1	5847	Urrao	Antioquia	26	11.54	Tropical Moist Zonobiome Orobiome
2	5847 54003	Abrego	Norte de Santander	20 22	7.30	Tropical Moist Zonobiome Orobiome Tropical Moist Zonobiome Orobiome
2	5284	Frontino	Antioquia	13	4.70	Tropical Moist Zonobiome Orobiome
4	66572	Pueblo Rico	Risaralda	12	4.70	Tropical Moist Zonobiome Orobiome
5	54820	Toledo	Norte de Santander	12	4.82 7.71	Tropical Moist Zonobiome Orobiome
					3.85	<u>^</u>
6	5887	Yarumal	Antioquia	11	3.85 3.84	Tropical Moist Zonobiome Orobiome
7	86749	Sibundoy	Putumayo	9		Tropical Moist Zonobiome Orobiome
8	76126	Darien	Valle del Cauca	9	3.41	Tropical Moist Zonobiome Orobiome
9	19256	El Tambo	Cauca	8	4.18	Tropical Moist Zonobiome Orobiome
10	86755	San Francisco	Putumayo	8	4.06	Tropical Moist Zonobiome Orobiome
11	68167	Charala	Santander	8	2.90	Tropical Moist Zonobiome Orobiome
12	25290	Fusagasuga	Cundinamarca	8	2.78	Tropical Moist Zonobiome Orobiome
13	54871	Villa Caro	Norte de Santander	7	3.37	Tropical Moist Zonobiome Orobiome
14	76306	Ginebra	Valle del Cauca	6	4.36	Tropical Moist Zonobiome Orobiome
15	47001	Santa Marta	Magdalena	6	2.83	Tropical Moist Zonobiome Orobiome
16	5364	Jardin	Antioquia	6	2.73	Tropical Moist Zonobiome Orobiome
17	5234	Dabeiba	Antioquia	6	2.09	Tropical Moist Zonobiome
18	5361	Ituango	Antioquia	6	2.07	Tropical Moist Zonobiome Orobiome
19	15051	Arcabuco	Boyacá	5	3.17	Tropical Moist Zonobiome Orobiome
20	5197	Cocorna	Antioquia	5	3.03	Tropical Moist Zonobiome Orobiome
21	52612	Ricaurte	Nariño	5	2.53	Tropical Moist Zonobiome
22	27075	Bahia Solano	Choco	5	2.01	Tropical Moist Zonobiome
23	68001	Bucaramanga	Santander	4	1.62	Pedobiome of the Humid Tropical Zonobiome
24	86001	Mocoa	Putumayo	3	2.00	Tropical Moist Zonobiome Orobiome
25	25120	Cabrera	Cundinamarca	3	1.13	Tropical Moist Zonobiome Orobiome
26	5107	Briceño	Antioquia	3	1.67	Tropical Moist Zonobiome Orobiome
27	27660	San Jose del Palmar	Choco	2	1.50	Tropical Moist Zonobiome
28	52079	Barbacoas	Nariño	2	1.50	Tropical Moist Zonobiome
29	5837	Turbo	Antioquia	2	1.33	Tropical Moist Zonobiome
30	76606	Restrepo	Valle del Cauca	2	1.14	Azonal Orobiome of the Humid Tropical Zonobiome
31	5031	Amalfi	Antioquia	2	1.07	Tropical Moist Zonobiome Orobiome
32	5034	Andes	Antioquia	1	1.00	Tropical Moist Zonobiome Orobiome
33	5400	La Union	Antioquia	1	1.00	Tropical Moist Zonobiome Orobiome
34	5670	San roque	Antioquia	1	1.00	Tropical Moist Zonobiome Orobiome
35	66440	Marsella	Risaralda	1	1.00	Tropical Moist Zonobiome Orobiome
36	52418	Los Andes	Nariño	1	1.00	Tropical Moist Zonobiome Orobiome
37	52435	Mallama	Nariño	1	1.00	Tropical Moist Zonobiome Orobiome
38	73168	Chaparral	Tolima	1	1.00	Tropical Moist Zonobiome Orobiome
39	41319	Guadalupe	Huila	1	1.00	Tropical Moist Zonobiome Orobiome
40	68770	Suaita	Santander	1	1.00	Tropical Moist Zonobiome Orobiome
41	54720	Sardinata	Norte de Santander	1	1.00	Humid Tropical Zonobiome
42	27491	Novita	Choco	1	1.00	Humid Tropical Zonobiome
43	86573	Puerto Leguizamo	Putumayo	1	1.00	Humid Tropical Zonobiome
44	15087	Belen	Boyaca	1	1.00	Azonal Orobiome of the Humid Tropical Zonobiome
45	54398	La Playa	Norte de Santander	1	1.00	Azonal Orobiome of the Humid Tropical Zonobiome
46	25326	Guatavita	Cundinamarca	1	1.00	Azonal Orobiome of the Humid Tropical Zonobiome
47	50689	San Martin	Meta	1	1.00	Tropical Moist Zonobiome Orobiome

The Andes forests are key ecosystems for maintaining and improving the threatened orchid populations in Colombia. Thanks to their unique conditions of high humidity, unseasonal temperatures, constant altitudinal gradient and specific forest structure (microclimatic variation given by the vertical gradient in the forest canopy) (Krömer *et al.*, 2007), which allow for the development of a wide variety of vascular epiphytes, a wide variety of orchid species can be found in these forests, including those analysed in this study (Zuleta *et al.*, 2016).

Previous research on the importance of Andean forests in orchid conservation indicates that the most likely future scenario is that these ecosystems will continue to fragment (Reina-Rodríguez *et al.*, 2017). Therefore, orchid species will have a more restricted habitat and endangered species will increase in number (Parra Sánchez *et al.*, 2016). However, the role of small reserves, where strategic sites are selected, will be key in maintaining this diversity and should be taken into account for future conservation strategies.

Priority Conservation Areas

Distribution of threatened orchid species in current protected areas

By superimposing the layer of municipalities with the presence of orchids on the layer of the National System of Protected Areas, it was possible to determine that out of the 192750.5 km², which comprise the approximate total area of the municipalities, only 33774.9 km² of this territory has some type of protected area, representing 17.5% of the total. Concerning the municipalities selected as priorities in the previous objective, these add up to an approximate area of 59836.8 km² of which 9.6% belong to the Protected Areas System.

On the other hand, the municipalities without records of threatened orchid species occupy approximately 948998 km², whose 16.24% belong to a protected area. This proportion is similar to the percentage of total terrestrial protected areas distributed throughout the country, 16.28% (Parques Nacionales Naturales, 2010).

Priority areas

According to the characteristics of the municipalities selected as priorities, four SSICOs located in the Andean region (Figure 9) were proposed, distributed among four provinces and 13 municipalities. A brief description of these SSICOs is presented below. In this description, some of their socio-economic characteristics were added, since these factors influence the management of natural resources. Thus, it is necessary to know them to understand each site's context better and take advantage of them to create effective conservation policies.

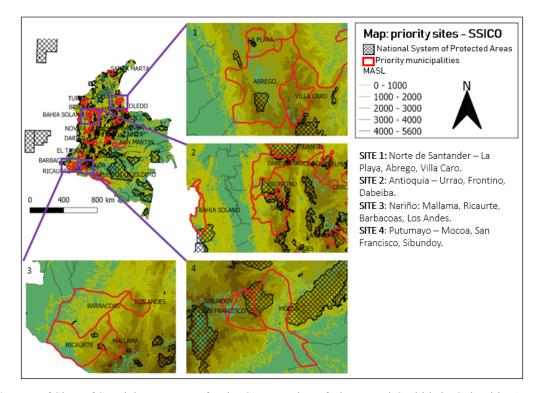


Figure 9. Map of Sites of Special Importance for the Conservation of Threatened Orchids in Colombia. A nationwide map is presented, followed by a zoom on the four SSICOs, with their corresponding enumeration.

SSICO 1. Area composed of municipalities of La Playa, Abrego, and Villa Caro, located in the north of the country in the department of Norte de Santander. Together, they are home to 27 species of threatened orchids grouped into six genera, three of which belong to the *Oncidiinae* subtribe (*Oncidium, Miltoniopsis*, and *Cyrtochilum*), two to the *Pleurothallidinae* subtribe (*Masdevallia* and *Restrepia*), one to the *Laeliinae* subtribe (*Cattleya*) and one to the *Maxillariinae* subtribe (*Anguloa*). Among the species found in this SSICO, *Restrepia aspasicensis* Rchb. f. and *Masdevallia ignea* Rchb. f., are those of greatest concern since they are part of the six species that are critically endangered and have only been registered in this province.

These added up to a rarity of 11.68 and comprised an area of 217779.7 ha. The National Protective Forestall Reserve Rio Algodonal, the Quebrada Tenería National Protected Forest Reserve and the Los Estoraques Unique Natural Area are located within these municipalities. In conjunction, they total 9434.7 ha, representing only 4.3% of the whole area of the municipalities and 0.04% of the whole area in the Protected Areas System.

The three municipalities add up to a population of about 52000 inhabitants. The economy of this area is based on livestock, mining (hydrocarbons, coal, clay, limestone, and construction materials), agriculture (sugar cane, corn) and trade. According to the department's environmental authorities, these anthropic activities, added to the severe deficiencies in the exercise of territorial environmental regulation, have generated a strong tendency to the exhaustion of the natural sustenance base and an increase in the deterioration of the environmental quality in the main hydrographic basins (Anon., 2015).

SSICO 2. formed by the municipalities of Urrao, Frontino, and Dabeiba, which are part of the department of Antioquia and have a total area of 86462.1 ha. They distribute 36 of the orchid species analyzed and complete a rarity value of 18.33, achieving the highest values of the four selected zones. Twenty-nine of these species belong to the tribe *Epidendreae*, (tribe with the largest number of threatened orchid species), divided into the subtribe *Pleurothallidinae* (3 genera), in which *Masdevallia apparitio* Luer & R. Escobar is found, the only species of the SSICO in critical threat, and the subtribe *Laeliinae* (1 genus). The remaining seven species belong to the tribe *Cymbidieae*, subtribes *Oncidiinae* (3 genera) and *Laeliinae* (1 genus).

The Urrao National Protected Forest Reserve, the Orchid National Natural Park, and the Carauta National Protected Forest Reserve fall under these municipalities jurisdiction, which together makes up an area of 86462.1 ha, representing 14.9% of the total area of the zone and 0.3% of the total area in the Protected Areas System.

These municipalities are part of the Sucio River watershed, where livestock activity is predominant, with milk production standing out like that with the greatest generation of employment, followed by sugarcane cultivation and forest exploitation. Its population reaches 88000 inhabitants, and the main conflicts in the area are generated by the unequal distribution of land and the restrictive possibility of access to sustainable production techniques and land use, making it difficult to improve the quality of life and contributing to the depletion and deterioration of the regional natural environment. Added to this problem is the presence of armed groups operating outside the law, which affect all socio-cultural and economic activities of a community trying to guarantee the food security of the family group (Muñoz, 2004).

Even though the area comprises a National Natural Park, which has as one of its conservation objectives to guarantee the conservation of orchid species present in the territory, the socio-ecological problems and the limited extension of the park render its efforts insufficient (Muñoz, 2004).

SSICO 3. comprises the municipalities of Mallama, Ricuaurte, Barbacoas, and Los Andes, and is located to the southwest of the country in Nariño department. These have an area of 540725.3 ha, on which nine of the species analyzed live. They are distributed in three subtribes (Oncidiinae, Pleurothallidinae, and Catasetinae) and five genera (Cycnoches, Miltoniopsis, Oncidium, Dracula, and Restrepia), with the particular characteristic that two of them belong to the genus Cycnoches (Cycnoches brachydactylon Schltr. and Cycnoches herrenhusanum Jenny & G. A. Romero), the only one present in the subtribe Catasetinae, which indicates that it has a marked phylogenetic distinctiveness, compared to the other genera analysed in the study. These municipalities include La Planada National Protected Forest Reserve, the Nembi River Upper Basin National Protected Forest Reserve, the Maindes Civil Society Nature Reserve, the Selva Húmeda Biotope, and Pueblo Viejo. These, despite being five protected areas, only cover a total of 7583.2 ha, representing 1.2% of the territory of the municipalities and 0.03% of the whole area in the Protected Areas System.

Approximately 86000 inhabitants populate these municipalities, mostly distributed in rural areas. Their productive systems are based on peasant agriculture, small farms or "minifundios", the main crop being sugarcane, which is exploited for panela production in rudimentary mills. Yet, its yields are low due to the characteristics of the soils firstly, and secondly, because of artisanal gold mining (Anon., 2016). The area has been highly affected by guerrilla groups that generate social problems such as forced displacement and the loss of bread products. In addition, there are further environmental problems associated with the production of illicit crops and illegal mining (75 illegal mines in the municipality of Barbacoas), which generate illegal deforestation of large amounts of forest, contamination of water sources and loss of fertile land. This situation has been exacerbated by the low institutional presence in rural areas, a situation that has transformed and coerced the community and the social fabric (Cadena, 2018).

SSICO 4. includes the municipalities of Mocoa, San Francisco, and Sibundoy, is located in the department of Putumayo, and completes an area of 193634.6 ha, where 13 of the threatened species are found, adding up to a rarity of 9.90. A special feature of this SSICO is that most of its species (9 spp) are endemic to this province, four of them categorised as "vulnerable" (*Cyrtochilum melanthes* (Rchb.f. & Warsz.) Kraenzl., *Anguloa eburnean* B. S. Williams, *Dracula exasperata* Luer & R. Escobar and *Masdevallia sernae* Luer & R. Escobar) and five as "endangered" (*Dracula alcithoë* Luer & R. Escobar, *Dracula octavioi* Luer & R. Escobar, *Dracula*

sibundoyensis Luer & R. Escobar, *Masdevallia cerastes* Luer & R. Escobar and *Dracula cochliops* Luer & R. Escobar).

Within these municipalities, the only existing protected area is the Mocoa River Upper Basin National Protected Forest Reserve with an area of 30848.7 ha, which corresponds to 15% of the total territory of the municipalities and 0.13% of the whole area in the Protected Areas System.

As Mocoa is the capital of the province, the sum of the population is the largest, reaching 111000 inhabitants among the three municipalities. Its economy is based mainly on three productive sectors: agricultural, mining, and the exploitation of forest resources. In the Sibundoy Valley, gold mining generates large revenues and, to a smaller extent, dairy farming and agriculture. In the municipality of San Francisco, clay exploitation for brick making is the main activity. In the municipality of Mocoa, agriculture is the basis of the economy, producing mainly corn, bananas, yucca, sugar cane, pineapple and citrus fruits (Anon., 2012).

The existence of areas for mining extraction generates socio-environmental conflicts. Despite its economic turnover, this activity implies the disappearance of the vegetation cover, the migration of wild fauna, the total disappearance of the soil, the generation of erosive processes and the contamination of water sources due to the increase in sediments and the dumping of Mercury, affecting the aquatic flora and fauna. What is more, the presence of drug trafficking and armed groups increases the pressure on rural communities (Anon., 2012).

In summary, the four SSICOs are composed of rural municipalities, which are difficult to access, poorly managed by public administrations and with socioeconomic characteristics that make them prone to land tenure conflicts, further complicating the management and conservation of biodiversity and natural resources. These characteristics hinder the fulfilment of the Action Plan for the Study and Conservation of Orchids in Colombia, specifically in its action line 2 "To effectively conserve native Colombian orchid species, guaranteeing them in-situ conservation in adequate habitats and their ex situ reproduction for research and reintroduction purposes".. Finally, this study considers that the main barrier to implementing this plan is that neither does legislation establish its mandatory compliance, nor are there national, regional, or local policies that incorporate it as a key element in managing the territories.

Conclusions

Based on the analysis of the distribution of threatened orchid species in the country, with the help of Marxan and geographic information systems, the authors of this study were able to determine that the 47 municipalities with the highest values of richness and rarity have a representation in the system of protected areas of less than 17%. The majority (33 municipalities) is located in the Andes forest (Tropical Moist Zonobiome Orobiome). From these results, an approximation is put forward on possible sites of special importance for the conservation of threatened orchids in Colombia, leading to four SSICOs that combine low protection and a high number of threatened species. The environmental agencies might consider these SSICOs as priority areas or starting points to the conservation of threatened orchids. From this, protection of the Andes forest, maintenance of natural flows, and interspecific relationships and services provided by these ecosystems can also be considered.

As far as this study is concerned, this is the first national-level approach to analyze the distribution of threatened orchid species at a local scale and propose priority areas for conservation. However, the authors are aware of the need to generate more detailed studies to design proposals for articulating the new conservation areas identified with the current system of protected areas, incorporating the research results into public decision-making.

Acknowledgments

We are grateful to two anonymous reviewers and the editor for their constructive comments and suggestions. We also thank the English-Language reviewer. We would also like to thank Ph.D. Monica Expósito-Granados for her constructive comments, which helped to improve the manuscript. This work has been financed with partial funding from PAIDI.

References

- Angelis, L. & Stamatellos, G. 2004. Multiple objective optimization of sampling designs for forest inventories using random search algorithms. Comput. Electron. Agric. 42: 129–148. doi: 10.1016/S0168-1699(03)00121-2
- Anonymous. 2010. Decreto 2372 de 2010 por el que se reglamenta el Sistema Nacional de Áreas Protegidas. Bogotá, Colombia.
- Anonymous. 2012. Plan Departamental de Desarrollo. Putumayo 2012–2020. Gobernación del Putumayo. Pp. 369. Mocoa, Colombia.
- Anonymous. 2015. Perfil de la Gestión Fiscal del Departamento de Norte de Santander. Pp 5. Cúcuta: Contraloría General de la República. Gerencia departamental de Norte de Santander, Colombia.
- Anonymous. 2016. Plan Participativo de Desarrollo Departamental de Nariño 2016–2019. Gobernación de Nariño. Pp 255. Pasto, Colombia.
- Anonymous. 2017. Resolución 1912 del 2017 por el cual se establece el listado de las especies silvestres amenazadas de la diversidad biológica colombiana continental y marino costera que se encuentran en el territorio nacional. Bogotá, Colombia.
- Arditti, J. 1992. History. In: Arditti, J. (Ed.). Fundamentals of orchid biology. Pp. 10–30. John Wiley & Sons, New York.
- Ball, I.R., Possingham, H.P. & Watts, M. 2009. Marxan and relatives: software for spatial conservation

prioritisation. In: Moilanen, A., Wilson, K.A. & Possingham H.P. (Eds.). Spatial conservation prioritisation: Quantitative methods and computational tools. Pp. 185–195.

- Betancur, J., Sarmiento, H., Toro-González, L. & Valencia J. (Eds.). 2015. Plan para el estudio y la conservación de las orquídeas en Colombia. Ministerio de Ambiente y Desarrollo Sostenible y Universidad Nacional de Colombia, Instituto de Ciencias Naturales, Colombia.
- Cadena, O. 2018. Reporte Final MIRA: Municipio de Barbacoas (Nariño, Colombia). Unidad de Manejo y Análisis de Información Colombia. UMAIC, Barbacoas.
- Calderón-Sáenz, E. 2006. Libro rojo de plantas de Colombia. Orquídeas primera parte. Serie Libros Rojos de Especies Amenazadas de Colombia volumen 6. Instituto Alexander von Humboldt - Ministerio de Ambiente, Vivienda y Desarrollo Territorial, Bogotá.
- Cárdenas, L. & Rodríguez, M. 2011. Estudio de la Agroindustria de las Flores en Colombia y la Creación de una Empresa Productora de Flores. Universidad de la Sabana, Bogotá.
- Castellanos-Castro, C. & Torres-Morales, G. 2018. Orquídeas de Cundinamarca: conservación y aprovechamiento sostenible. Instituto de Investigación de Recursos Biológicos Alexander von Humboldt, Pontificia Universidad Javeriana, Jardín Botánico de Bogotá "José Celestino Mutis", Corporación Colombiana de Investigación Agropecuaria Corpoica, Gobernación de Cundinamarca, Bogotá.
- Díaz-Álvarez, E.A., Torres-Galeano, C., Rojas-Cortés, Á.P. & De La Barrera, E. 2015. In vitro germination and development of two endangered endemic Colombian orchids Cattleya mendelii and Cattleya quadricolor. Gayana Bot. 72(2): 213–220. doi: 10.4067/S0717-66432015000200005
- Domínguez, F. (Eds.). 2001. Boletín de la Comisión de Flora del Comité Español de la Unión Mundial para la Conservación de la Naturaleza. IUCN. Conservación Vegetal. Universidad Autónoma de Madrid, Facultad de Ciencias. V.A. Impresores S.A., Madrid.
- Doumenge, C., Gilmour, D., Perez, M.R. & Blockhus, J. 1995. Tropical montane cloud forests: Conservation status and management issues. In: Hamilton, L.S., Juvik, J.O., Scatena, F.N. (Eds.). Tropical Montane Cloud Forests Ecological Studies. Pp. 100–110. Springer-Verlag, Berlin. doi: 10.1007/978-1-4612-2500-3 2
- Dressler, R. 1982. Ecology. In: Dressler R.L. (Ed.). The Orchids. Natural History and Classification. Pp. 74– 120. Smithsonian Institution, Washington.
- Fonseca, F. & Torres, A. (Eds.). 2007. Ecosistemas continentales, costeros y marinos de Colombia. IDEAM. Imprenta Nacional de Colombia, Bogotá.
- Forero-Medina, G. & Joppa, L. 2010. Representation of Global and National Conservation Priorities by Colombia's Protected Area Network. PLoS ONE 5(10): 1–11. doi: 10.1371/journal.pone.0013210
- Gentry, A. & Dodson, C. 1987. Diversity and Biogeography of Neotropical Vascular Epiphytes. Ann. Missouri Bot. 74(2): 205–233. doi: 10.2307/2399395

- Guhl, E. 2016. El país geográfico. In: Guhl, E.(Ed.). Colombia: bosquejo de su geografía tropical. Pp. 27– 45. Ediciones Uniandes, Bogotá.
- Idárraga, A., Ortiz, R., Callejas, R. & Merello, M. 2011. Flora de Antioquia: Catálogo de las plantas vasculares. vol. II. Listado de las plantas vasculares del departamento de Antioquia. Programa Expedición Antioquia-2103. Series Biodiversidad y Recursos Naturales. Universidad de Antioquia, Missouri Botanical Garden, Sant Louis.
- Krömer, T., Kessler, M. & Gradstein, S. 2007. Vertical stratification of vascular epiphytes in submontane and montane forest of the Bolivian Andes: the importance of the understory. Plant Ecol. 189: 261–278. doi: 10.1007/s11258-006-9182-8
- Loos, S.A. 2011. Marxan analyses and prioritization of the central interior ecoregional assessment. BC J. Ecosyst. Manag. 12(1): 68–97.
- Martínez, S., Bonilla, M. & López, H. 2016. Listado de la Flora Orchidaceae de Santander y Comentarios Sobre sus Especies Endémicas. Revista Facultad de Ciencias Básicas. 11(2): 54–111. doi: 10.18359/rfcb.1299
- Martínez-Hernández, F., Medina-Cazorla, J.M., Mendoza-Fernández, A., Pérez-García, F.J., Sánchez-Gómez, P., Garrido-Becerra, J.A., Gil C. & Mota, J.F. 2009.
 Preliminary essay on the chorology of the Iberian gypsicolous flora: rarity and richness of the gypsum outcrops. Acta Bot. Gallica 156(1): 9–18. doi: 10.1080/12538078.2009.10516138
- Martínez-Hernández, F., Pérez-García, F.J., Garrido-Becerra, J.A., Mendoza-Fernández, A.J., Medina-Cazorla, J.M., Martinez-Nieto, M.I., Merlo Calvente, M.E. & Mota Poveda, J.F. 2011. The distribution of Iberian gypsophilous flora as a criterion for conservation policy. Biodivers. Conserv. 20: 1353–1364. doi: 10.1007/s10531-011-0031-2
- Mendoza-Fernández, A., Pérez-García, F.J., Medina-Cazorla, J.M., Martínez-Hernández, F., Garrido-Becerra, J.A., Salmerón Sánchez, E. & Mota, J.F. 2010. Gap Analysis and selection of reserves for the threatened flora of eastern Andalusia, a hot spot in the eastern Mediterranean region. Acta Bot. Gallica 157(4): 749–767. doi: 10.1080/12538078.2010.10516245
- Mittermeier, R.A., Mittermeier, C.G. & Gil, P.R. 1999. Megadiversity: Earth's biologically wealthiest nations. Chelonian Conserv. Biol. 3(3): 537–537.
- Myers, N., Mittermeier, R., Mittermeier, C., da Fonseca, G. & Kents, J. 2000. Biodiversity hotspots for conservation priorities. Nature 403: 853–858. doi: 10.1038/35002501
- Muñoz, R., Gaviria, J., Gómez, R., Ramírez, S., Gil, A. & Pacheco, C. 2004. Plan Básico de Manejo 2005–2009 Parque Natural Las Orquídeas. Pp: 163. Parques Nacionales Naturales de Colombia Dirección Territorial Noroccidente, Medellín.
- Ordoñez-Blanco, J. 2013. Avances para la conservación de Masdevallia caudata Lindl. (Pleurothallidinae: Orchidaceae) en Bogotá D. C. y su área de influencia. Lankesteriana 13: 1–2. doi: 10.15517/LANK.V0I0.11628
- Ordóñez-Blanco, J. 2017. Las orquídeas de Guayabetal, Cundinamarca - Colombia. Orquideología 34(2): 198– 215.

- Orejuela-Gartner, J. 2012. Orchids of the cloud forests of southwestern Colombia and opportunities for their conservation. Eur. J. Environ. Sci. 2(1): 19–32. doi: 10.14712/23361964.2015.84
- Parra Sánchez, E., Armenteras, D. & Retana, J. 2016. Edge Influence on Diversity of Orchids in Andean Cloud Forests. Forests 7(63): 1–13. doi: 10.3390/f7030063
- Pérez-García, F.J., Cueto, M., Peñas, J., Martínez-Hernández, F., Medina-Cazorla, J.M., Garrido-Becerra, J.A. & Mota, J.F. 2007. Selection of an endemic flora reserve network and its biogeographical significance in the Baetic ranges (Southern Spain). Acta Bot. Gallica 154(4): 545–571. doi: 10.1080/12538078.2007.10516080
- Pressey, R.L. & Taffs, K.H. 2001. Scheduling conservation action in production landscapes: priority areas in western New South Wales defined by irreplaceability and vulnerability to vegetation loss. Biological Conservation, 100: 355–376. doi: 10.1016/S0006-3207(01)00039-8
- Posada, J. 2018. Odontoglossum crispum. Orquideología 35(1): 4–7.
- Rahbek, C. 1997. The relationship among area, elevation, and regional species richness in neotropical birds. The American Naturalist, 149(5): 875-902. doi: 10.1086/286028
- Rangel, J.O., Lowy, P. & Aguilar, M. 2011. Marco General y Alcances del Estudio. In: Rangel, J.O. (Ed.). Colombia. Diversidad Biótica I. Pp. 17–24. Instituto de Ciencias Naturales de la Universidad Nacional de Colombia, Bogotá.
- Reid, W. 1998. Biodiversity hotspots. Trends Ecol. Evol. 13(7): 275–280. doi: 10.1016/S0169-5347(98)01363-9
- Reina-Rodríguez, G. & Ospina-Calderón, N. 2013. Plan de manejo para la conservación de *Cattleya quadricolor* Lindl. en el Valle del Cauca, Colombia. Lankesteriana 13: 1–2. doi: 10.15517/LANK.V0I0.11631
- Reina-Rodríguez, G.A., Rubiano Mejía, J.E., Castro Llanos, F.A. & Soriano, I. 2017. Orchid distribution and bioclimatic niches as a strategy to climate change in areas of tropical dry forest in Colombia. Lankesteriana 17(1): 17–47. doi: 10.15517/lank. v17i1.27999
- Salazar Mercado, S.A. & Vega-Contreras, N.A. 2017. Asymbiotic seed germination and in vitro propagation of Cattleya trianae Linden & Reichb.f. (Orchidaceae). Acta Agron. 66(4): 544–548. doi: 10.15446/acag. v66n4.63597
- Sánchez, C. 1993. Comparettia Ignea Ortiz, sp. Orquideología 19(1): 10–13.
- Schultz, L., Folke, C. & Olsson, P. 2007. Enhancing ecosystem management through social-ecological inventories: lessons from Kristianstads Vattenrike, Sweden. Environmental Conservation, 34(2): 140–152. doi: 10.1017/S0376892907003876
- Stevens, G. C. 1992. The elevational gradient in the altitudinal range: an extension of Rapoport's latitudinal

rule to altitude. Am. Nat.140(6): 893–911. doi: 10.1086/285447

- Szlachetko, D.L. & Kolanowska, M. 2019. Taxonomic revision of the genus Cranichis (Orchidaceae, Cranichideae) in Colombia. Peer J. 7(5): e7385. doi: 10.7717/peerj.7385
- University of Costa Rica. 2012a. Bibliographia Orchidologica Ortiziana. Lankesteriana 12(2): 84–92.
- Vélez De Vill, C. 2015. Restrepia pandurata una orquídea perdida. Orquidelogía 32(1): 93–95.
- Villegas, F. 2015. Odontoglossum harryanum Rchb f. 1886. Orquideología 32(2): 172–173.
- Villegas, F. 2016. Masdevallia hortensis Luer & R. Esocbar. Orquideología 33(2): 175–177.
- Viveros, P. & Higgins, W. 2007. Checklist of Pleurothallidinae from Colombia. Selbyana 28(1): 13– 90. doi: 10.2307/41760291
- Walter, H. 1977. Zonas de vegetación y clima. Breve exposición desde el punto de vista causal. Ed. Omega, S.A., Barcelona.
- Yepes-Rapelo, D., Carbonó-Delahoz, E. & Pinto-Méndez, M. 2015. Orquídeas del río Gaira, Sierra Nevada de Santa Marta, Colombia. Revista de la Academia Colombiana de Ciencias Exactas, Físicas y Naturales 39(153): 475–480. doi: 10.18257/raccefyn.244
- Zuleta, D., Benavides, A., López-Ríos, V. & Duque, A. 2016. Local and regional determinants of vascular epiphyte mortality in the Andean mountains of Colombia. J. Ecol. 104: 841–849. doi: 10.1111/1365-2745.12563

Websites

- GBIF.org. 2019. GBIF Home Page. Downloading GBIF Records. Available from: <u>https://www.gbif.org</u>
- QGIS Development Team. 2019. QGIS Geographic Information System. Open Source Geospatial Foundation Project. Available from: <u>https://www.qgis.</u> <u>org</u>
- University of Costa Rica. 2012b. The Botanical Databases of Botanical Garden Lankester at the University of Costa Rica "EPIDENDRA". Available from: <u>http://</u> www.epidendra.org/taxones/index.html
- LMMC. 2019. Megadiverse countries. Like-Minded Mega Diverse Countries. Available from: <u>http://</u> paisesmegadiversos.org/colombia/
- SIAC. 2019. Catálogo de Geoservicios del Sistema de Información Ambiental de Colombia. <u>http://181.225.72.78/Portal-SIAC-web/faces/</u> Dashboard/catalogoMapa/catalogoMapaSIAC.xhtml
- Missouri Botanical Garden. 2019. Database Tropicos. Available from: <u>http://www.tropicos.org/</u>
- Parques Nacionales Naturales. 2010. Registro Único Nacional de Áreas Protegidas – RUNAP. Available from: <u>http://www.parquesnacionales.gov.co/portal/es/</u> sistema-nacional-de-areas-protegidas-sinap/registrounico-nacional-de-areas-protegias/

Appendix 1. List of threatened orchid species in Colombia with their updated nomenclature. Asterics indicate name	S
modified from the Red Book of threatened species in Colombia 2006.	

Updated Nomenclature 2019	Red Book Nomenclature 2006	IUCN
Anguloa brevilabris Rolfe	Anguloa brevilabris	EN
Anguloa cliftonii Rolfe	Anguloa cliftonii	EN
<i>Anguloa clowesii</i> Lindl.	Anguloa clowesii	EN
Anguloa eburnea B. S. Williams	Anguloa eburnea	VU
Anguloa hohenlohii C. Morren	Anguloa hohenlohii	EN
Anguloa virginalis Linden ex Schltr.	Anguloa virginalis	VU
Cattleya dowiana Bateman & Rchb.f.	Cattleya dowiana	VU
Cattleya mendelii Dombrain	Cattleya mendelii	EN
Guarianthe patinii Dressler & W.E.Higgins	*Cattleya patinii	VU
Cattleya quadricolor Lindl. ex Bateman	Cattleya quadricolor	EN
Cattleya schroederae Sander	Cattleya schroederae	VU
Cattleya trianae Linden & Rchb. f.	Cattleya trianae	EN
Cattleya warscewiczii Rchb. f.	Cattleya warscewiczii	VU
<i>Comparettia ignea</i> P. Ortiz	Comparettia ignea	CR
Coryanthes flava G. Gerlach	Coryanthes flava	VU
Coryanthes toulemondiana G. Gerlach & T. Franke	Coryanthes toulemondiana	VU
Coryanthes villegasiana N. Peláez	Coryanthes villegasiana	VU
Cycnoches barthiorum G. F. Carr & Christenson	Cycnoches barthiorum	VU
Cycnoches brachydactylon Schltr.	Cycnoches brachydactylon	EN
Cycnoches egertonianum Bateman	*Cycnoches densiflorum	VU
Cycnoches herrenhusanum Jenny & G. A. Romero	Cycnoches herrenhusanum	VU
Dracula alcithoë Luer & R. Escobar	Dracula alcithoë	EN
Dracula amaliae Luer & R. Escobar	Dracula amaliae	VU
Dracula andreettae Luer (Luer)	Dracula andreettae	VU
Dracula aphrodes Luer & R. Escobar	Dracula aphrodes	VU
Dracula bella (Rchb. f.) Luer	Dracula bella	VU
Dracula bellerophon Luer & R. Escobar	Dracula bellerophon	EN
Dracula benedictii (Rchb. f.) Luer	Dracula benedictii	VU
Dracula berthae Luer & R. Escobar	Dracula berthae	VU
Dracula carcinopsis Luer & R. Escobar	Dracula carcinopsis	EN
Dracula chiroptera Luer & Malo	Dracula chiroptera	VU
Dracula citrina Luer & R. Escobar	Dracula citrina	VU
Dracula cochliops Luer & R. Escobar	Dracula cochliops	EN
Dracula cutis-bufonis Luer & R. Escobar	Dracula cutis-bufonis	VU
Dracula decussata Luer & R. Escobar	Dracula decussata	VU
Dracula diabola Luer & R. Escobar	Dracula diabola	VU
Dracula diana Luer & R. Escobar	Dracula diana	VU
Dracula exasperata Luer & R. Escobar	Dracula exasperata	VU
Dracula gigas (Luer & Andreetta) Luer	Dracula gigas	VU
Dracula gorgona (H. J. Veitch) Luer & R. Escobar	Dracula gorgona	VU
Dracula gorgonella Luer & R. Escobar	Dracula gorgonella	VU
Dracula insolita Luer & R. Escobar	Dracula insolita	VU
Dracula lehmanniana Luer & R. Escobar	Dracula lehmanniana	VU
Dracula lemurella Luer & R. Escobar	Dracula lemurella	EN
Dracula levii Luer	Dracula levii	EN
Dracula ligiae Luer & R. Escobar	Dracula ligiae	VU
Dracula minax Luer & R. Escobar	Dracula minax	VU

Updated Nomenclature 2019	Red Book Nomenclature 2006	IUCN
Dracula nosferatu Luer & R. Escobar	Dracula nosferatu	EN
Dracula nycterina (Rchb. f.) Luer	Dracula nycterina	EN
Dracula octavioi Luer & R. Escobar	Dracula octavioi	EN
Dracula ophioceps Luer & R. Escobar	Dracula ophioceps	EN
Dracula orientalis Luer & R. Escobar	Dracula orientalis	VU
Dracula ortiziana Luer & R. Escobar	Dracula ortiziana	VU
Dracula pholeodytes Luer & R. Escobar	Dracula pholeodytes	VU
Dracula posadarum Luer & R. Escobar	Dracula posadarum	VU
Dracula psittacina (Rchb. f.) Luer & R. Escobar	Dracula psittacina	VU
Dracula robledorum (P. Ortiz) Luer & R. Escobar	Dracula robledorum	EN
Dracula roezlii (Rchb. f.) Luer	Dracula roezlii	VU
Dracula sergioi Luer & R. Escobar	Dracula sergioi	VU
Dracula severa (Rchb. f.) Luer	Dracula severa	EN
Dracula sibundoyensis Luer & R. Escobar	Dracula sibundoyensis	EN
Dracula syndactyla Luer	Dracula syndactyla	VU
Dracula velutina (Rchb. f.) Luer	Dracula velutina	VU
Dracula verticulosa Luer & R. Escobar	Dracula verticulosa	VU
Dracula villegasii Königer	Dracula villegasii	VU
Dracula vinacea Luer & R. Escobar	Dracula vinacea	VU
Dracula vlad-tepes Luer & R. Escobar	Dracula vlad-tepes	VU
Embreea rodigasiana (Claes ex Cogn.) Dodson	Embreea rodigasiana	VU
Lycaste campbellii C. Schweinf.	Lycaste campbellii	VU
Lycaste macrobulbon (Hook.) Lindley	Lycaste macrobulbon	VU
Lycaste schilleriana Rchb. f.	Lycaste schilleriana	VU
Lycaste xytriophora Linden & Rchb. f.	Lycaste xytriophora	VU
Masdevallia alismifolia Kraenzl.	Masdevallia alismifolia	EN
Masdevallia angulifera Rchb. f. ex Kraenzl	Masdevallia angulifera	VU
Masdevallia anisomorpha Garay	Masdevallia anisomorpha	EN
Masdevallia apparitio Luer & R. Escobar	Masdevallia apparitio	CR
Masdevallia arangoi Luer & R. Escobar	Masdevallia arangoi	EN
Masdevallia assurgens Luer & R. Escobar	Masdevallia assurgens	VU
Masdevallia buccinator Rchb. f. & Warsc.	Masdevallia buccinator	EN
Masdevallia cacodes Luer & R. Escobar 1982	Masdevallia cacodes	EN
Masdevallia caesia Roezl	Masdevallia caesia	VU
Masdevallia caudata Lindl.	Masdevallia caudata* Masdevallia expansa*	EN
Masdevallia cerastes Luer & R. Escobar	Masdevallia cerastes	EN
Masdevallia clandestina Luer & R. Escobar	Masdevallia clandestina	VU
Masdevallia coccinea Linden ex Lindl	Masdevallia coccinea	EN
Masdevallia crescenticola Lehm. & Kraenzl.	Masdevallia crescenticola	VU
Masdevallia discolor Luer & R. Escobar	Masdevallia discolor	VU
Masdevallia dryada Luer & R. Escobar	Masdevallia dryada	VU
Masdevallia elephanticeps Rchb. f. & Warsc.	Masdevallia elephanticeps	EN
Masdevallia encephala Luer & R. Escobar	Masdevallia encephala	VU
Masdevallia falcago Rchb. f.	Masdevallia falcago	EN
Masdevallia fasciata Rchb. f.	Masdevallia fasciata	EN
Masdevallia foetens Luer & R. Escobar	Masdevallia foetens	EN
Masdevallia civilis Rchb.f. & Warsz	*Masdevallia fragrans	EN
Masdevallia gilbertoi Luer & R. Escobar	Masdevallia gilbertoi	EN
Masdevallia heteroptera Rchb. f.	Masdevallia heteroptera	VU

Masdevallia stenorhynchos Kraenzl.

Masdevallia sumapazensis P. Ortiz

Masdevallia urceolaris Kraenzl

Masdevallia trochilus Linden & André

Masdevallia strumosa P. Ortiz & E. Calderón-Sáenz

Updated Nomenclature 2019	Red Book Nomenclature 2006	IUCN
Masdevallia hians Linden & Rchb. f.	Masdevallia hians	VU
Masdevallia hieroglyphica Rchb. f.	Masdevallia hieroglyphica	EN
Masdevallia hortensis Luer & R. Escobar	Masdevallia hortensis	VU
Masdevallia hylodes Luer & R. Escobar	Masdevallia hylodes	EN
Masdevallia ignea Rchb. f.	Masdevallia ignea	CR
Masdevallia indecora Luer & R. Escobar	Masdevallia indecora	VU
Masdevallia leontoglossa Rchb. f.	Masdevallia leontoglossa	EN
Masdevallia ludibunda Rchb. f.	Masdevallia ludibunda	VU
Masdevallia macrura Rchb. f.	Masdevallia macrura	EN
Masdevallia mandarina (Luer & R. Escobar) Luer	Masdevallia mandarina	VU
Masdevallia marthae Luer & R. Escobar	Masdevallia marthae	VU
Masdevallia mastodon Rchb. f.	Masdevallia mastodon	VU
Masdevallia medusa Luer & R. Escobar	Masdevallia medusa	EN
Masdevallia mejiana Garay	Masdevallia mejiana	EN
Masdevallia melanoxantha Lindl. & Rchb. f.	Masdevallia melanoxantha	VU
Masdevallia meleagris Lindl.	Masdevallia meleagris	VU
Masdevallia misasii Braas	Masdevallia misasii	EN
Masdevallia mooreana Rchb. f.	Masdevallia mooreana	EN
Masdevallia mutica Luer & Escobar	Masdevallia mutica	VU
<i>Aasdevallia navicularis</i> Garay & Dunst	Masdevallia navicularis	VU
<i>Aasdevallia niesseniae</i> Luer	Masdevallia niesseniae	CR
Masdevallia nivea (Luer & R. Escobar) Luer & R. Escobar	Masdevallia nivea	VU
Aasdevallia odontocera Luer & R. Escobar	Masdevallia odontocera	VU
Masdevallia oscarii Luer & R. Escobar	Masdevallia oscarii	VU
Masdevallia os-draconis Luer & R. Escobar	Masdevallia os-draconis	VU
Masdevallia pachyantha Rchb. f.	Masdevallia pachyantha	VU
Masdevallia pachysepala (Rchb. f.) Luer	Masdevallia pachysepala	EN
Masdevallia pardina Rchb. f.	Masdevallia pardina	VU
Masdevallia pastinata Luer 1997	Masdevallia pastinata	VU
Masdevallia pescadoënsis Luer & R. Escobar	Masdevallia pescadoënsis	EN
Masdevallia pteroglossa Schltr.	Masdevallia pteroglossa	VU
Diodonopsis pterygiophora (Luer & R.Escobar) Pridgeon & M.W.Chase	*Masdevallia pterygiophora	EN
Masdevallia purpurella (Luer & R.Escobar) Luer & R. Escobar	Masdevallia purpurella	VU
Masdevallia racemosa Lindl.	Masdevallia racemosa	EN
Masdevallia renzii Luer	Masdevallia renzii	VU
Masaevania renzii Luei Masdevallia rhinophora Luer & R. Escobar	Masdevallia rhinophora	VU VU
Aasdevallia saltatrix Rchb. F	Masaevallia rhinophora Masdevallia saltatrix	VU VU
Masaevania sanairix Keno. F Masdevallia sanctae-rosae Kraenzl.	Masaevallia saltairix Masdevallia sanctae-rosae	VU VU
Aasaevailia sanctae-rosae Kraenzi. Aasdevallia schizantha Kraenzi.	Masaevallia sanctae-rosae Masdevallia schizantha	
Aasaevallia schizanina Kraenzi. Aasdevallia schlimii Linden ex Lindl.	Masaevallia schizantna Masdevallia schlimii	VU VU
		VU
Aasdevallia schmidt-mummii Luer & R. Escobar	Masdevallia schmidt-mummii Masdevallia scabias	EN
Masdevallia scobina Luer & R. Escobar	Masdevallia scobina	EN
Masdevallia segurae Luer & R. Escobar	Masdevallia segurae	EN
Aasdevallia sernae Luer & R. Escobar	Masdevallia sernae	VU
Masdevallia siphonantha Luer	Masdevallia siphonantha	VU
Masdavallia stanorhynchos Kraenzl	Masdavallia stanorhynchos	EN

Masdevallia stenorhynchos

Masdevallia sumapazensis Masdevallia trochilus

Masdevallia strumosa

Masdevallia urceolaris

EN

VU

VU

VU

EN

Jpdated Nomenclature 2019	Red Book Nomenclature 2006	IUCN
Aasdevallia valenciae Luer & R. Escobar	Masdevallia valenciae	EN
<i>Iasdevallia velella</i> Luer	Masdevallia velella	VU
<i>Masdevallia velifera</i> Rchb. f.	Masdevallia velifera	EN
<i>Iasdevallia ventricularia</i> Rchb. f.	Masdevallia ventricularia	EN
<i>lasdevallia vieirana</i> Luer & R. Escobar	Masdevallia vieirana	VU
<i>lasdevallia virgo-cuencae</i> Luer & Andreetta	Masdevallia virgo-cuencae	VU
<i>Iasdevallia wuellneri</i> P. Ortiz	Masdevallia wuellneri	VU
<i>lasdevallia xanthina</i> Rchb. f.	Masdevallia xanthina	VU
<i>lasdevallia zapatae</i> Luer & R. Escobar	Masdevallia zapatae	EN
filtoniopsis phalaenopsis (Rchb.f.) Garay & Dunst.	Miltoniopsis phalaenopsis	VU
liltoniopsis vexillaria (Rchb. f.) GodLebeuf	Miltoniopsis vexillaria	VU
ncidium alberti (P.Ortiz) M.W. Chase & N.H. Williams	*Odontoglossum alberti	VU
ncidium alvarezii (P.Ortiz) M.W. Chase & N.H. Williams	*Odontoglossum alvarezii	VU
ncidium aspidorhinum (F. Lehm.) M.W. Chase & N.H. Williams	*Odontoglossum aspidorhinum	VU
ncidium auriculatum (Rolfe) M.W. Chase & N.H. Williams	*Odontoglossum auriculatum	VU
vrtochilum melanthes (Rchb.f. & Warsz.) Kraenzl.	*Odontoglossum bachmannii	VU
ncidium blandum (Rchb.f.) M.W.Chase & N.H. Williams	*Odontoglossum blandum	VU
ncidium crinitum (Rchb.f.) M.W. Chase & N.H. Williams	*Odontoglossum crinitum	VU
ncidium alexandrae (Bateman) M.W. Chase & N.H. Williams	*Odontoglossum crispum	EN
ncidium crocidipterum (Rchb.f.) M.W. Chase & N.H. Williams	*Odontoglossum crocidipterum	VU
yrtochilum dipterum (Lindl.) Kraenzl.	*Odontoglossum dipterum	VU
ncidium gloriosum (Linden & Rchb.f.) M.W.Chase & N.H.Williams	*Odontoglossum gloriosum	VU
ncidium harryanum (Rchb.f.) M.W.Chase & N.H. Williams	*Odontoglossum harryanum	EN
vrtochilum ioplocon (Rchb.f.) Dalström	*Odontoglossum ioplocon	VU
yrtochilum ixioides Lindl.	*Odontoglossum ixioides	VU
vrtochilum leucopterum (Rchb.f.) Dalström	*Odontoglossum leucopterum	VU
ncidium mirandum (Rchb.f.) M.W.Chase & N.H. Williams	*Odontoglossum mirandum	VU
ncidium naevium (Lindl.) Beer	*Odontoglossum naevium	VU
ncidium nevadense (Rchb.f.) M.W.Chase & N.H. Williams	*Odontoglossum nevadense	EN
ncidium nobile (Rchb.f.) M.W.Chase & N.H. Williams	*Odontoglossum nobile	VU
ncidium portmannii (Bockemühl) M.W.Chase & N.H. Williams	*Odontoglossum portmannii	VU
ncidium povedanum (P.Ortiz) M.W.Chase & N.H. Williams	*Odontoglossum povedanum	VU
ncidium praenitens (Rchb.f.) M.W.Chase & N.H.Williams	*Odontoglossum praenitens	VU
ncidium reversoides M.W.Chase & N.H.Williams	*Odontoglossum reversum	VU
yrtochilum revolutum (Lindl.) Dalström	*Odontoglossum revolutum	VU
ncidium rhynchanthum (Rchb.f.) M.W.Chase & N.H. Williams	*Odontoglossum rhynchanthum	EN
ncidium subuligerum (Rchb.f.) M.W.Chase & N.H. Williams	*Odontoglossum subuligerum	VU
ncidium tripudians (Rchb.f. & Warsz.) M.W. Chase & N.H. Williams	*Odontoglossum tripudians	VU
ncidium wallisii (Linden & Rchb.f.) M.W. Chase & N.H. Williams	*Odontoglossum wallisii	VU
yrtochilum weirii (Rchb.f.) Dalström	*Odontoglossum weirii	VU VU
toglossum arminii (Rchb. f.) Garay & Dunst.	Otoglossum arminii	VU VU
estrepia aristulifera Garay & Dunst	Restrepia aristulifera	VU VU
estrepia aspasicensis Rchb. f.	Restrepia aspasicensis	CR
	Restrepia chameleon	U VU
estrepia chameleon Luer & R. Escobar	· ·	VU VU
estrepia chocoensis Garay	Restrepia chocoensis	
estrepia chrysoglossa Luer & R. Escobar	Restrepia chrysoglossa	VU
estrepia cuprea Luer & R. Escobar	Restrepia cuprea	EN
estrepia echinata Luer & R. Escobar	Restrepia echinata	VU
estrepia echo Luer & R. Escobar	Restrepia echo	VU

Updated Nomenclature 2019	Red Book Nomenclature 2006	IUCN
Restrepia falkenbergii Rchb. f.	Restrepia falkenbergii	EN
Restrepia limbata Luer & R. Escobar	Restrepia limbata	VU
Restrepia metae Luer & R. Escobar	Restrepia metae	VU
Restrepia nittiorhyncha (Lindl.) Garay	Restrepia nittiorhyncha	EN
Restrepia pandurata Rchb. f.	Restrepia pandurata	CR
Restrepia purpurea Luer & R. Escobar	Restrepia purpurea	VU
Restrepia sanguinea Rolfe	Restrepia sanguinea	VU
Restrepia seketti Luer & R. Escobar	Restrepia seketti	VU
Restrepia tabeae H. Mohr	Restrepia tabeae	VU
Restrepia tsubotae Luer & R. Escobar	Restrepia tsubotae	EN